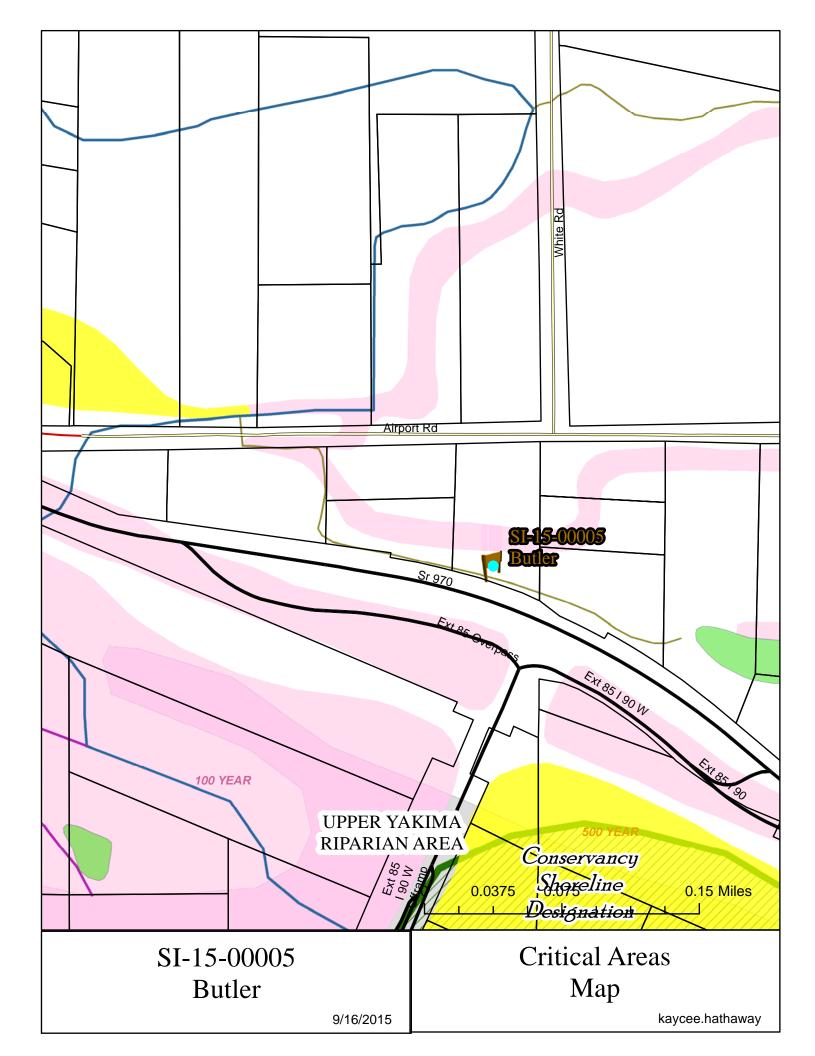
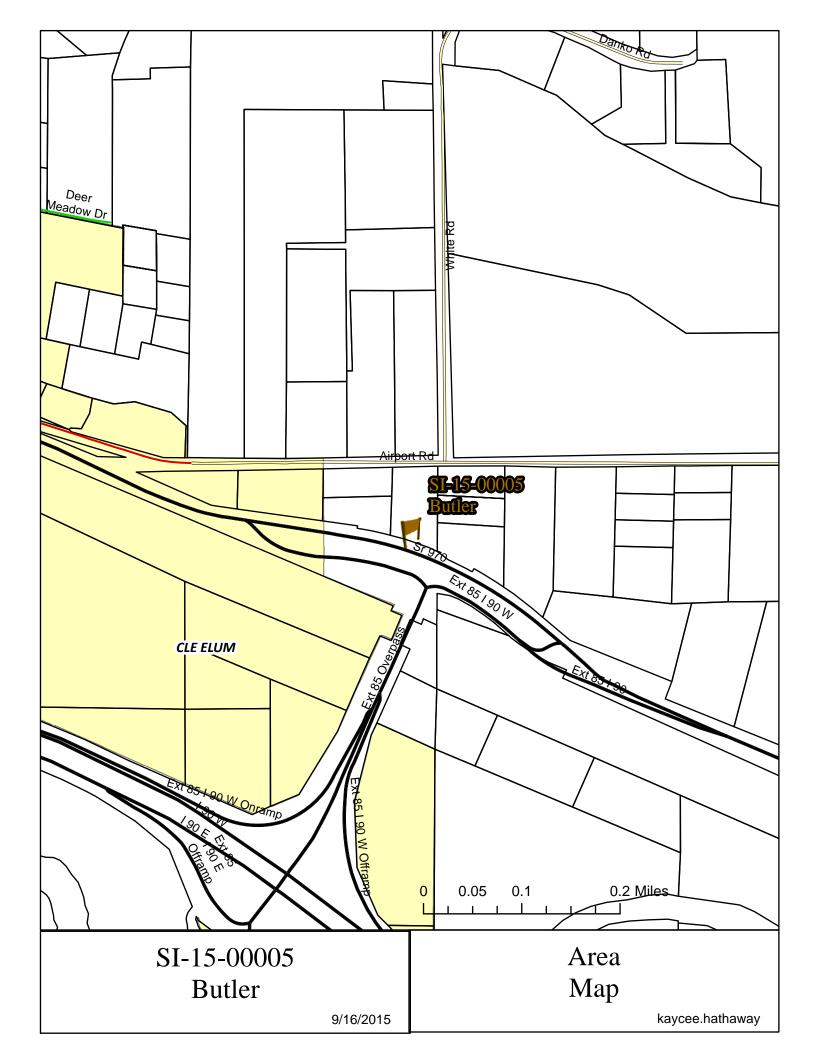
# **Critical Areas Checklist**

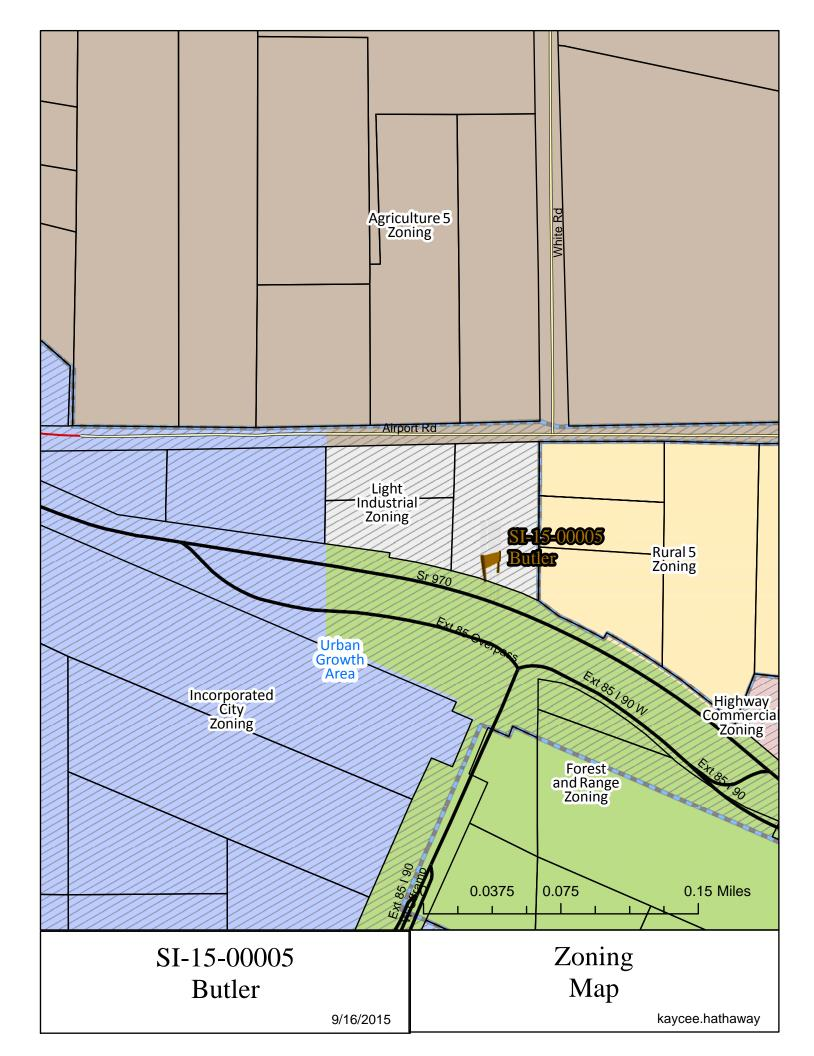
Wednesday, September 16, 2015	
Application File Number SI-15-00005	<i>6</i> 4
Planner Kaycee Hathaway	
Is SEPA required 🗌 Yes 🗹 No	▶*
Is Parcel History required?	
What is the Zoning? Light Industrial	•
Is Project inside a Fire District? Yes No	
If so, which one? Fire District 7	<b>a</b>
Is the project inside an Irrigation District?	
If so, which one?	
Does project have Irrigation Approval? 🗌 Yes 🛛 🗹 No	
Which School District? Cle Elum- Roslyn	
Is the project inside a UGA? $\blacksquare$ Yes $\square$ No	
If so which one? Cle Elum	
Is there FIRM floodplain on the project's parcel? $igvee  extsf{Y}$ Yes $igvee  extsf{N}$ No	
If so which zone? 100 Year	
What is the FIRM Panel Number? 5300950261B	
Is the Project parcel in the Floodway? $\Box$ Yes $\checkmark$ No	
Does the project parcel contain a shoreline of the State? $\ \square$ Yes $\ igvee$ No	
If so what is the Water Body?	
What is the designation?	
Does the project parcel contain a Classified Stream? $\Box$ Yes $\checkmark$ No	
If so what is the Classification?	
Does the project parcel contain a wetland?	
If so what type is it?	
Does the project parcel intersect a PHS designation? $\Box$ Yes $ullet$ No	
If so, what is the Site Name?	
Is there hazardous slope in the project parcel? $\Box$ Yes $\checkmark$ No	
If so, what type?	


Does the project parcel abut a DOT road? $\checkmark$ Yes $\Box$ No				
If so, which one? SR 970				
Does the project parcel abut a Forest Service road? $\Box$ Yes $\checkmark$ No				
If so, which one?				
Does the project parcel intersect an Airport overlay zone ? $\Box$ Yes $igveed V$ No				
If so, which Zone is it in?				
Does the project parcel intersect a BPA right of way or line? $\Box$ Yes $\checkmark$ No				
If so, which one?				
Is the project parcel in or near a Mineral Resource Land? $\Box$ Yes $igveed Y$ No				
If so, which one?				
Is the project parcel in or near a DNR Landslide area? $\begin{tabular}{ll} $$ Yes & $$ $$ $$ No $$$				
If so, which one?				
Is the project parcel in or near a Coal Mine area? $\hfill Yes$ $\hfill Yes$ No				
What is the Seismic Designation? D1				
Does the Project Application have a Title Report Attached? $\Box$				
Does the Project Application have a Recorded Survey Attached? $\Box$				
Have the Current Years Taxes been paid? $\square$				











## **SIGN PERMIT APPLICATION**

(For a permit to place a sign on a structure or site in accordance with KCC 17.72)

Please type or print clearly in ink. Attach additional sheets as necessary. Pursuant to KCC 15A.03.040, a complete application is determined within 28 days of receipt of the application submittal packet and fee. The following items must be attached to the application packet.

#### **REQUIRED ATTACHMENTS**

Site Plan showing the location of the sign, all roads and drives, setbacks from property lines, distance from right-of-way edge (Distance from the edge of a right-of-way shall be measured horizontally along a line normal or perpendicular to the center line of the highway).

Description of proposed sign: include dimensions, height and size of posts or footings, a statement of the precise location where the sign is to be erected or maintained, and a statement of the proposed size and shape of the design. Include a picture/visual of the sign if available.

Project Narrative responding to Question 9 on the following pages.

Ø

#### **APPLICATION FEES:**

75.00 Kittitas County Community Development Services (KCCDS)**\$75.00 Total fees due for this application** (One check made payable to KCCDS)

]	FOR STAFF USE ONI	LY	
Application Received By (CDS Staff Signature):			PAID
- Em	DATE: SHE-15	RECEIPT #	AUG 1 8 2015
			KITTITAS CO. date st SD6 in box

COMMUNITY PLANNING • BUILDING INSPECTION • PLAN REVIEW • ADMINISTRATION • PERMIT SERVICES • CODE ENFORCEMENT

FORM LAST REVISED: 04/21/11 Page 1 of 3

### GENERAL APPLICATION INFORMATION

		<b>GENERAL APPLICATION INFORMATION</b>	REGENZET
1.		and day phone of land owner(s) of record: (s) required on application form.	AUB 1 4 2815
	Name:	Esser Burler	KITTITAS COUNT
	Mailing Address:	740 AIRPORT Rol Cle elum	RECEIVED
	City/State/ZIP:	740 AIRPORT Rel cle elum Cle-elum, WA 9890	
	Day Time Phone:	1-206-276-4227	AUG 1 8 2015
	Email Address:		KITTITAS CULLYIY CDS
2.		and day phone of authorized agent, if different from land indicated, then the authorized agent's signature is required f	lowner of record:
	Agent Name:	CASCADE Sign / Dez weigan	Ø
	Mailing Address:	108 W. megn que	
	City/State/ZIP:	XxKing WA 98902	
	Day Time Phone:	509-972-8099	
	Email Address:	Dez. CASCADE O Gmail. (	com
3.	Name, mailing address If different than land ow	and day phone of other contact person ner or authorized agent.	
	Name:		
	Mailing Address:	<u></u>	
	City/State/ZIP:		
	Day Time Phone:		
	Email Address:		
4.	Street address of prope		
	Address:	740 AIRPORT Rd	
	City/State/ZIP:	cle elum, WA	
5.	Legal description of pr	operty (attach additional sheets as necessary):	
6.	Tax parcel number:	20-15-34058-0003	
7.	Property size:	S'X 2001	(acres)
8.	Land Use Information:		
	Zoning: Ag E	Comp Plan Land Use Designation:	
	$\bigcirc$	Page 2 of 3	

#### <u>PROJECT NARRATIVE</u> (INCLUDE RESPONSES AS AN ATTACHMENT TO THIS APPLICATION)

9. Narrative project description (include as attachment): Please include at minimum the following information in your description: describe project size, location, water supply, sewage disposal and all qualitative features of the proposal; include every element of the proposal in the description.

#### AUTHORIZATION

10. Application is hereby made for permit(s) to authorize the activities described herein. I certify that I am familiar with the information contained in this application, and that to the best of my knowledge and belief such information is true, complete, and accurate. I further certify that I possess the authority to undertake the proposed activities. I hereby grant to the agencies to which this application is made, the right to enter the above-described location to inspect the proposed and or completed work.

<u>All correspondence and notices will be transmitted to the Land Owner of Record and copies sent to the authorized</u> <u>agent or contact person, as applicable.</u>

Signature of Authorized Agent: (REQUIRED if indicated on application)

X

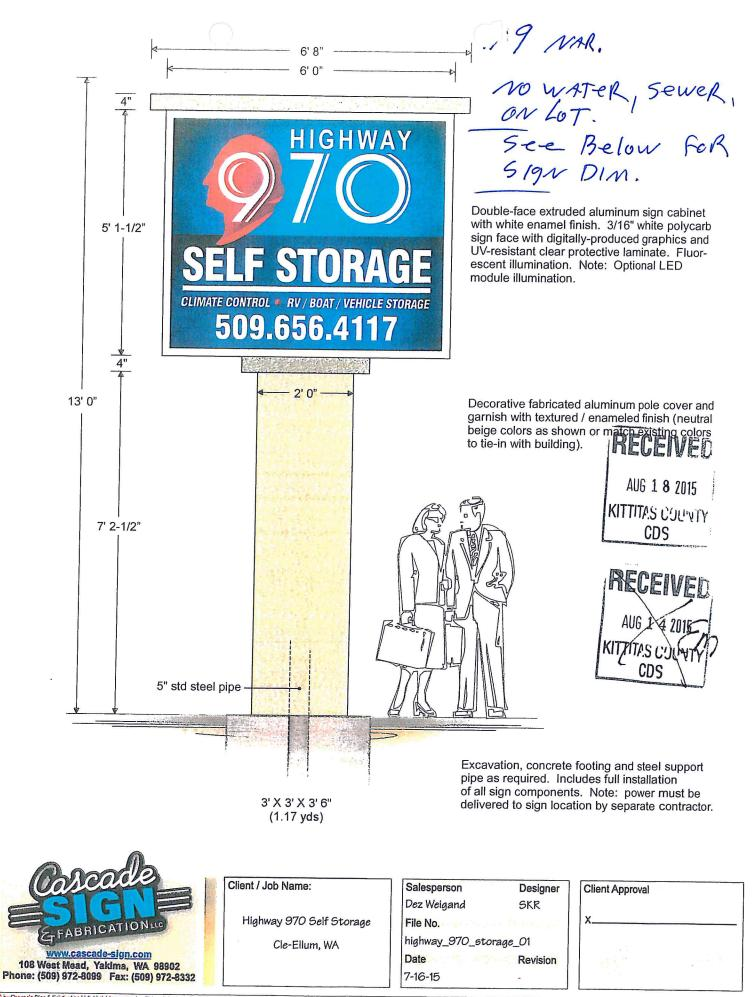
Signature of Land Owner of Record (Required for application submittal):

X (OUT of CONVINY) CASCADE SIGN/

Date:

8/18/15

Date:



Cost by Cascade Sign & Fabrication LLC All rights reserved - This original design is the property of Cascade Sign & Fabrication until transfer by sale and is protected by federal copyright laws. Reproduction of this design or its use for construction without approval is expressly forbidden In the event of such, Cascade Sign will be due compensation for time invested. The proposed signage is conlingent upon verification of conditions and dimensions, and is subject to local ordinances. Unforeen conditions may warrant installation extras. The images drawn in this rendering are for general representation only and may differ in appearance from the actual finished product. Specific details regarding color, lighting effects, aftermarket product capabilities, etc, can be provided as samples and/or specific product documentation on request

